

# Anderson Dam Seismic Retrofit Project Update

Morgan Hill Public Meeting | April 10, 2019



#### Agenda

- Project Components
- Key Project Impacts
- Ongoing Investigations and CEQA Studies
- ► Q&A

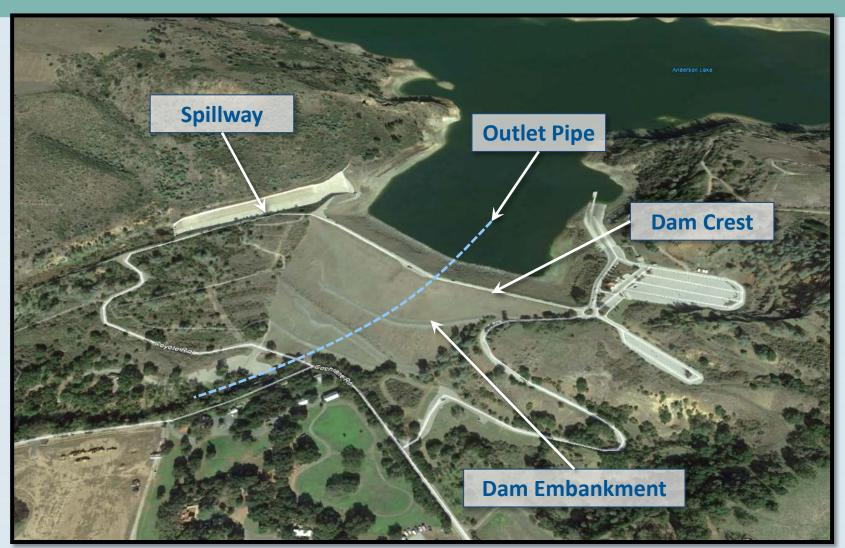


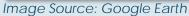


# **Project Components**



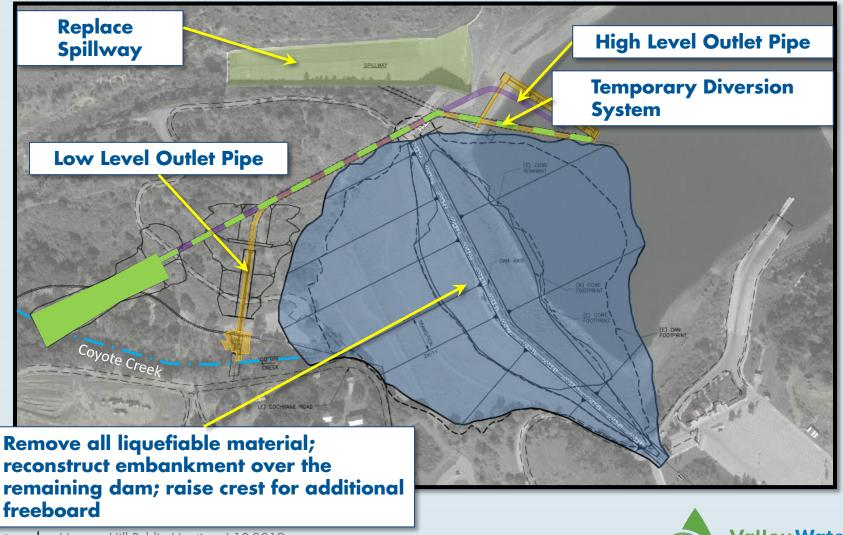
#### **Anderson Dam Existing Configuration**







#### **Project Components**

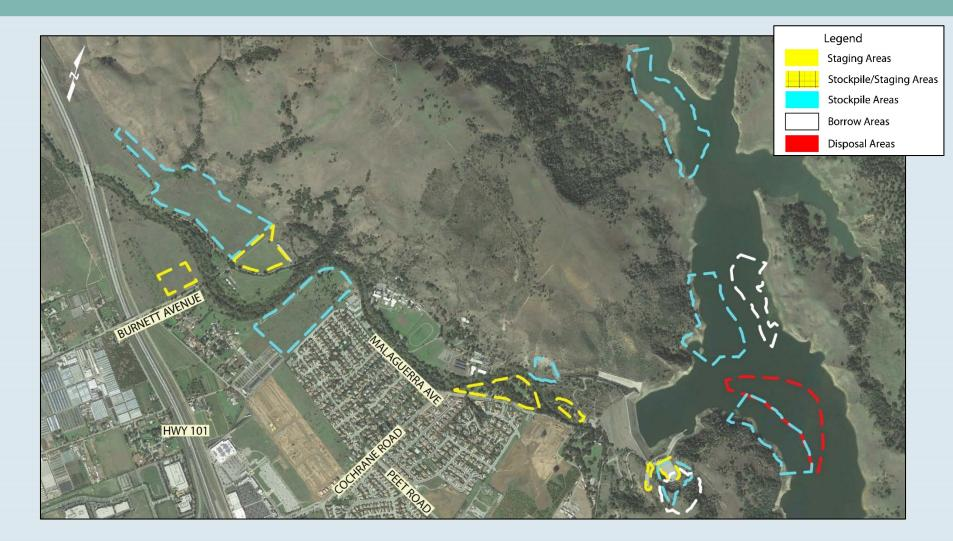




# **Key Project Impacts**

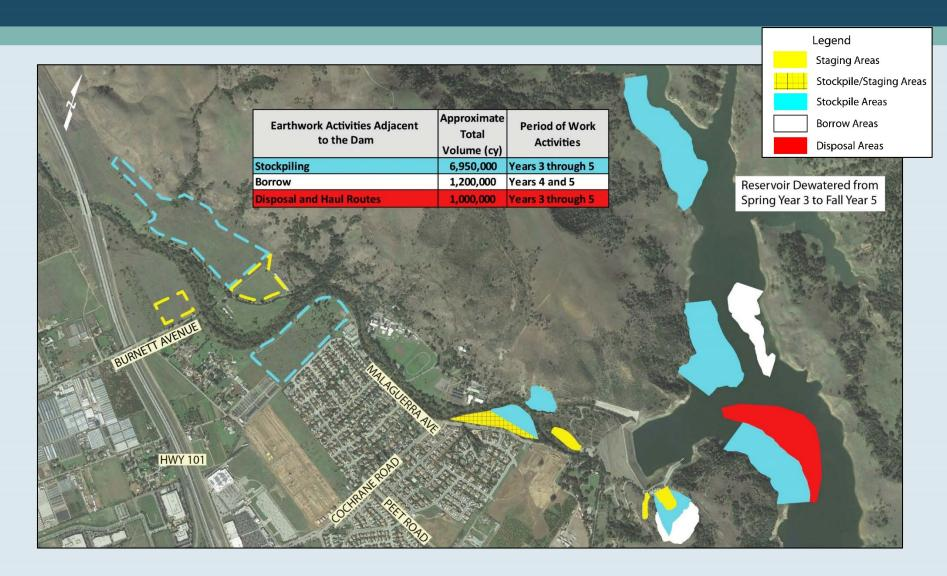


#### **Project Impacts - Overview**



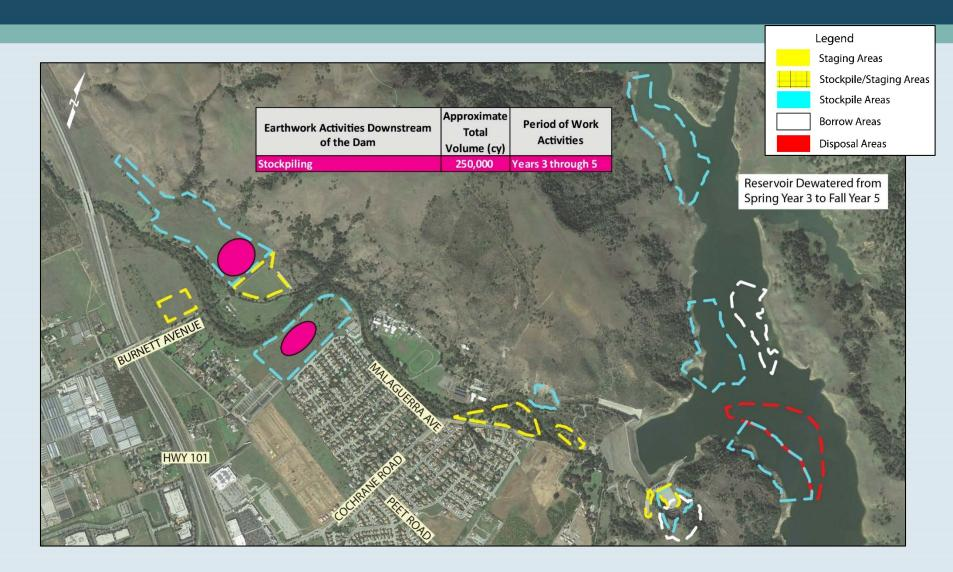


# Project Impacts - Adjacent to/in Reservoir



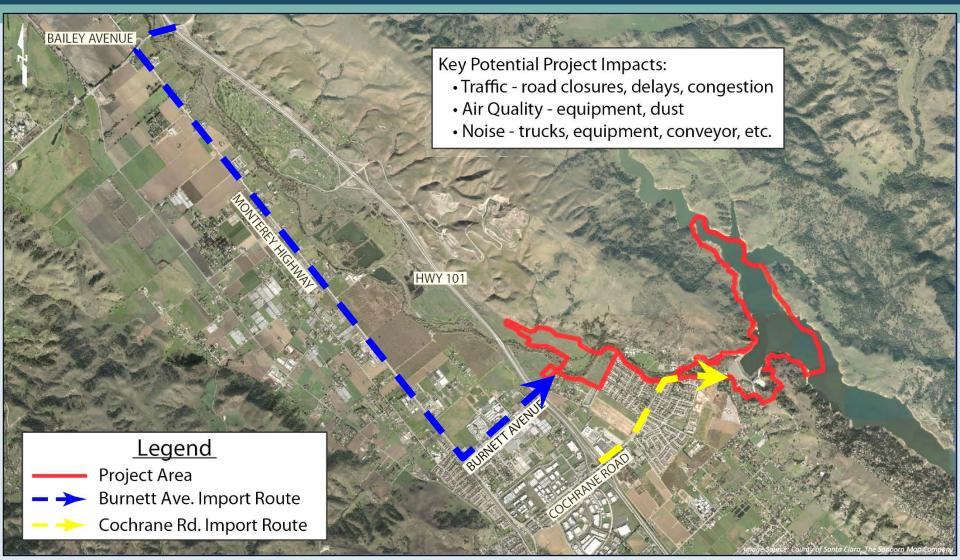


#### Project Impacts - Downstream



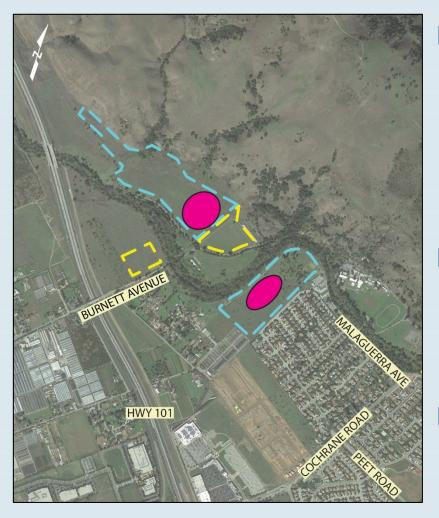


#### Import Materials Project Impacts





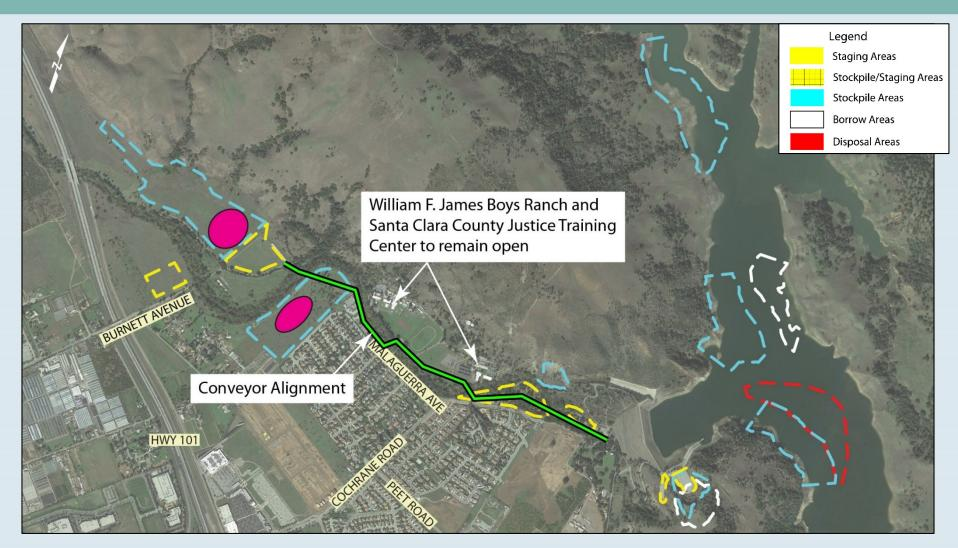
#### **Project Impacts - Conveyor**



- ~250,000 cy of import material to be stockpiled downstream and will need to be transported to the dam via a conveyor or trucks
- Conveyor or trucks would be used April through October of Construction Years 4 and 5
- Three conceptual alternatives are being considered

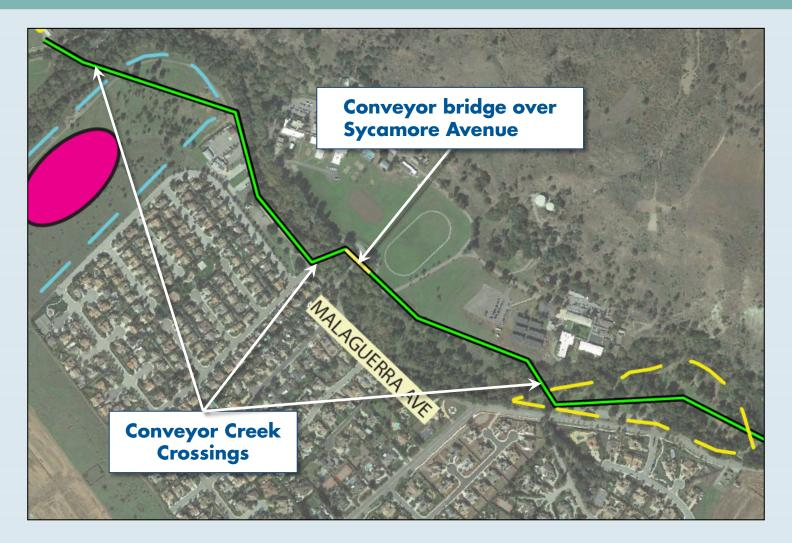


#### Alternative 1 - Conveyor on County Property



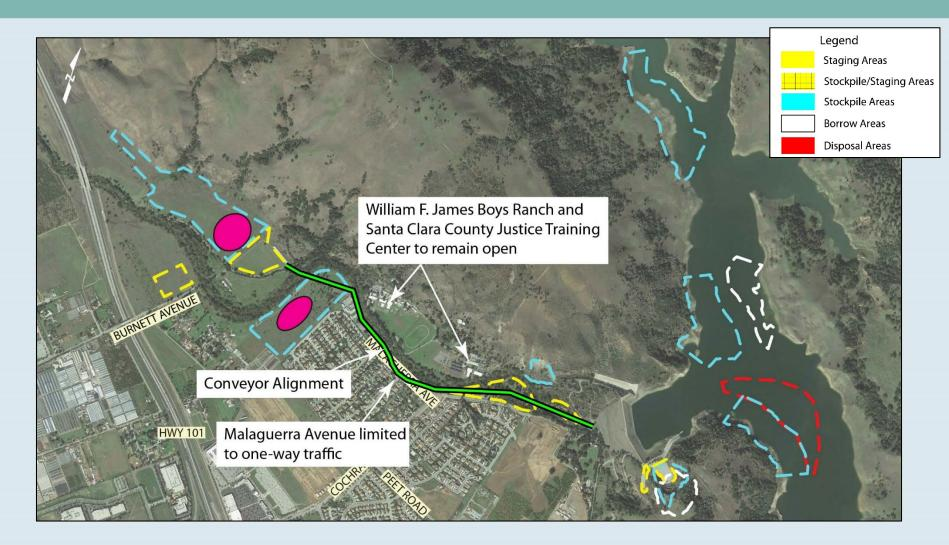


## **Alternative 1 - Impacts to County Property**





#### Alternative 2 – Conveyor along Malaguerra



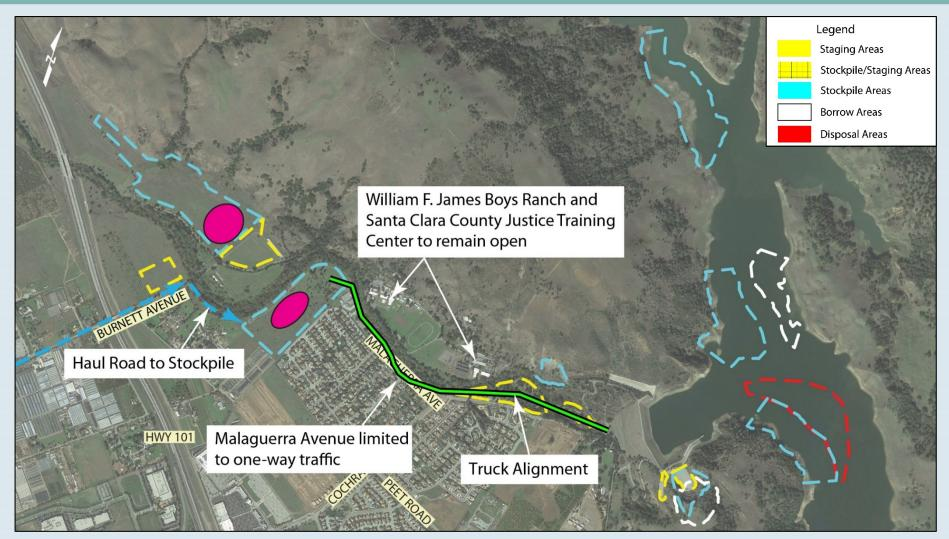


#### Alternative 2 - Impacts to Malaguerra Avenue



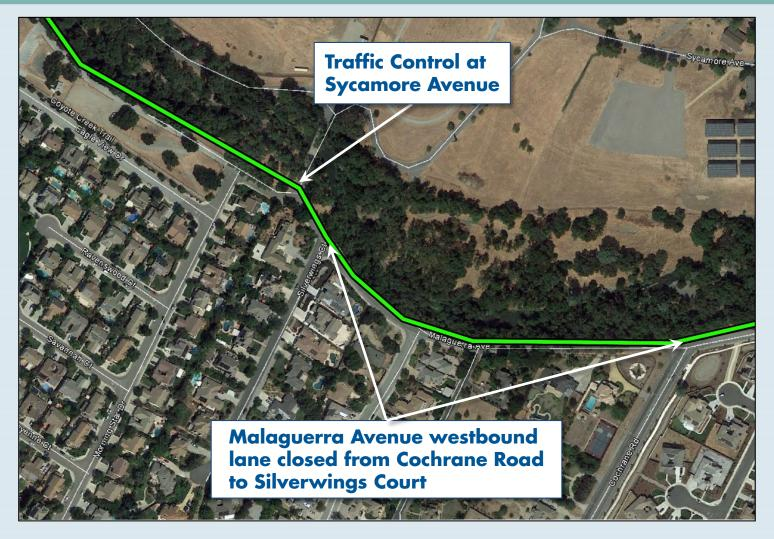


#### Alternative 3 – Trucks along Malaguerra





#### Alternative 3 - Impacts to Malaguerra Avenue

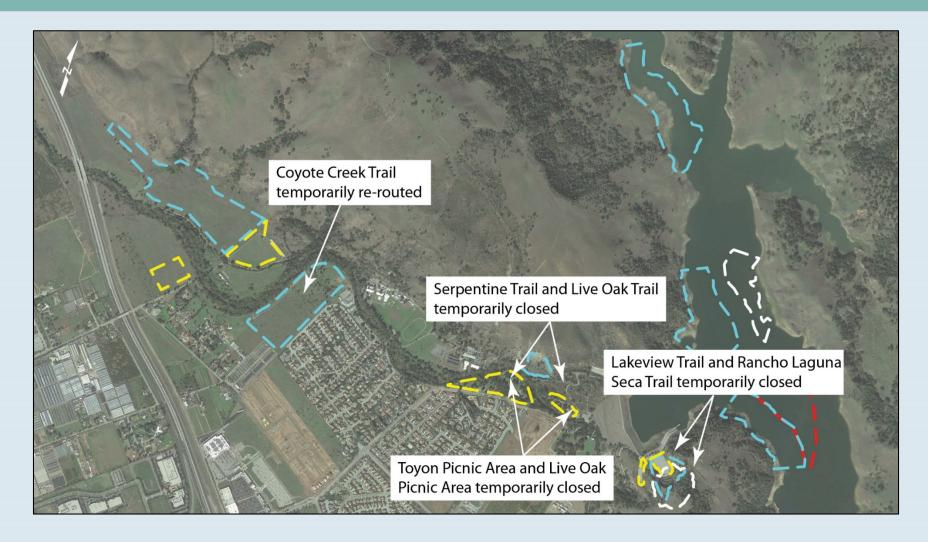




## **Typical Covered Conveyor**

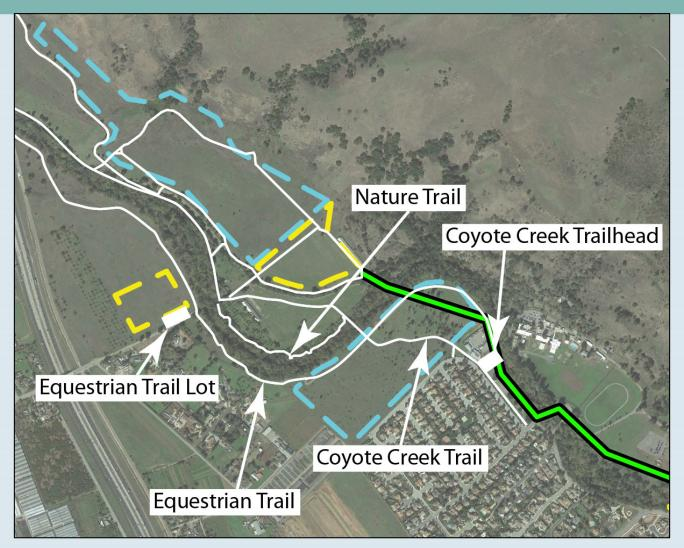


## Project Impacts - Trails



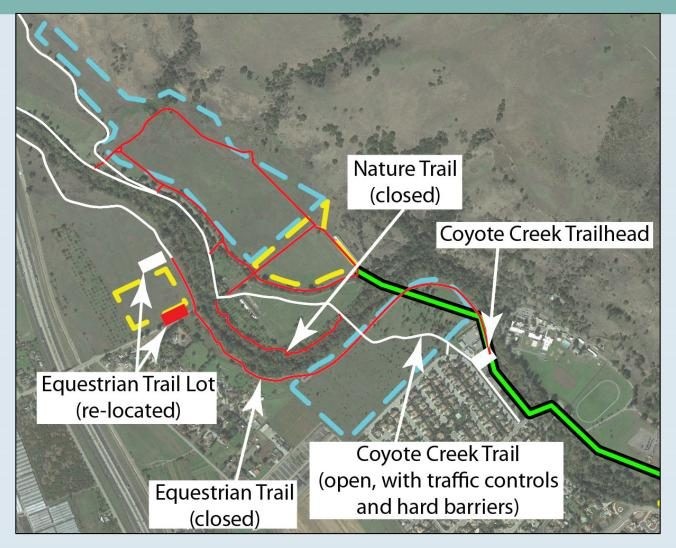


#### Project Impacts - Existing Downstream Trails



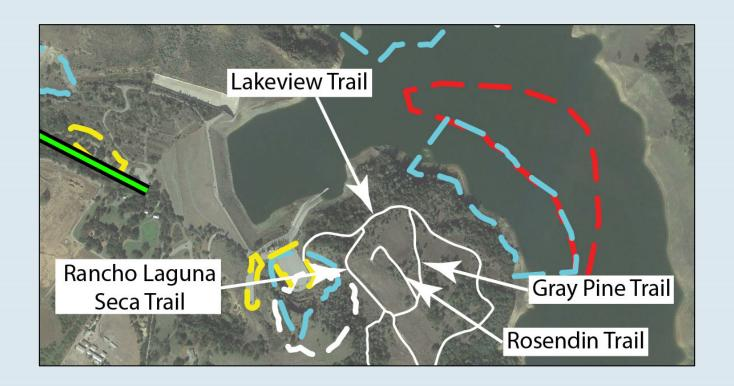


# Project Impacts – Proposed Downstream Trail Closures



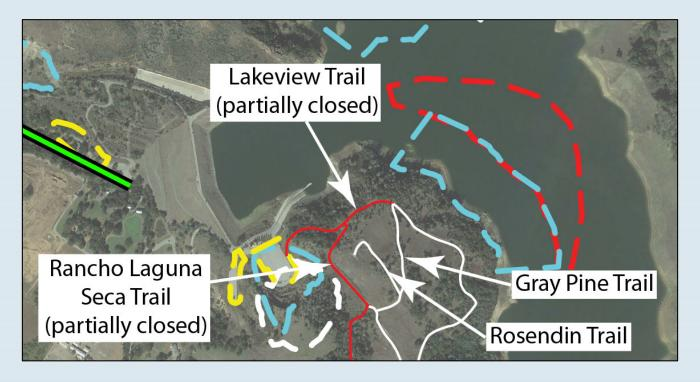


#### Project Impacts - Existing Upstream Trails





# Project Impacts – Proposed Upstream Trail Closures



Public access to Gray Pine Trail and Rosendin Trail will be temporarily closed during blasting operations at Basalt Hill.



#### **Project Impacts - Boating**

- ▶ Potential for some boating at Anderson until construction starts, depending on the rainfall received each year.
- ➤ Once construction starts, the reservoir will be closed to recreational use as the water level will be lowered in preparation for embankment construction.
- ► After construction, the reservoir can be refilled to its full capacity for recreational use.



#### **Cochrane Road Closure During Construction**





#### **Post-Construction Roads and Parking**







# Ongoing Investigations and CEQA Studies



#### Topics to be Fully Evaluated by EIR

- Aesthetics
- Air Quality
- Biological Resources
- Cultural
- Geology and Soils
- Greenhouse Gas Emissions
- Hazards and Hazardous Materials

- Hydrology, Geomorphology, and Water Quality
- Land Use Planning
- Noise and Vibration
- Recreation
- Transportation and Traffic
- Utility and Service Systems
- Cumulative Impacts



# Summary of Studies Being Completed for EIR (1 of 2)

- Visual studies regional and local character
- Air quality pollutants, dust, and emissions
- Biological resources wetland delineation; plant, terrestrial, and fish species distribution, abundance, and habitat assessments; evaluating wildlife movements
- Cultural resources surveys for historical and archeological resources throughout the proposed Area of Potential Effect (APE)
- Studies for seismic hazards and landslides
- Greenhouse gas emissions and energy use
- Studies to ascertain the occurrence of hazardous materials, naturally occurring asbestos, and wildland fire hazards



# Summary of Studies Being Completed for EIR (2 of 2)

- Hydrology studies estimate flow rates from storms; establish baseline conditions of water quality metrics (e.g., dissolved oxygen, temperature, turbidity, etc.); effects on groundwater, etc.
- Studies of noise and vibrations from various project components
- Evaluate long-term and short-term impacts to local and regional recreation
- ► Traffic studies to evaluate access points; evaluate changes in level of service to transit systems and/or pedestrian and bicycle use
- Studies to evaluate effects on wastewater treatment facilities, water treatment facilities, and water supply

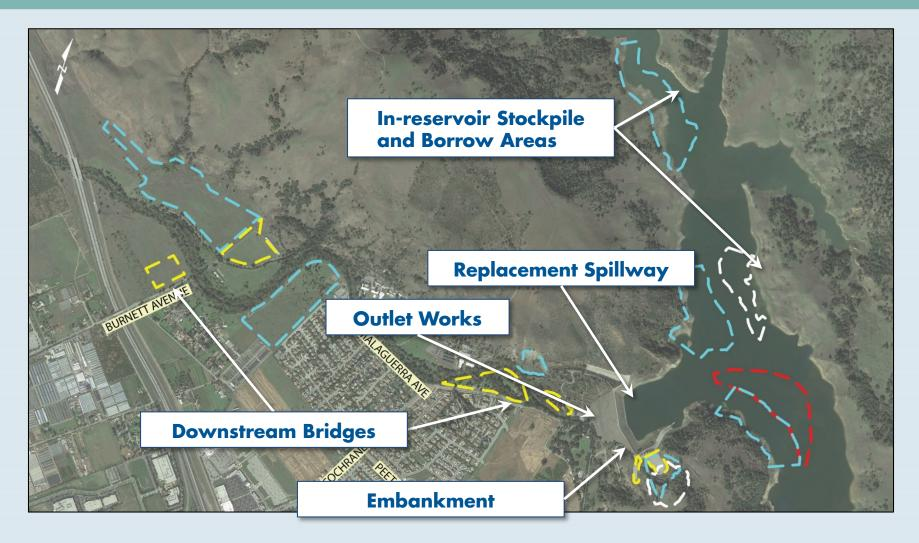


#### **Upcoming Archeological Investigations**



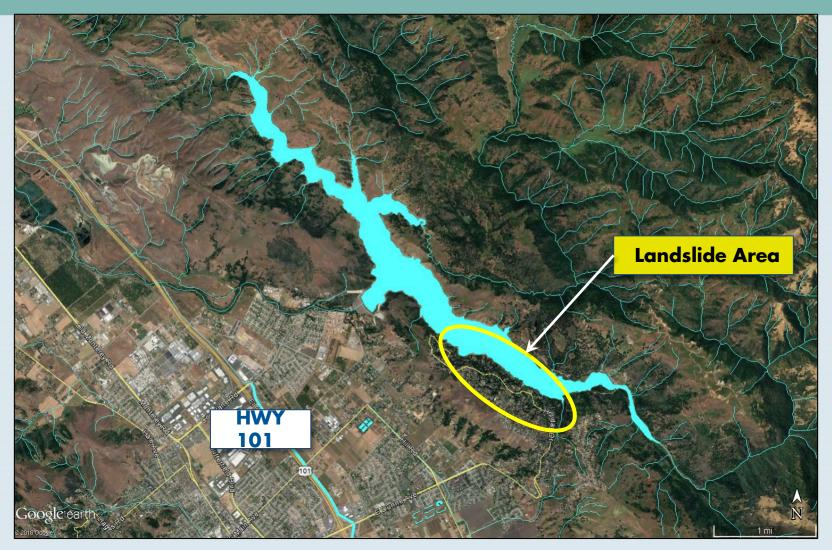


#### **Upcoming Geotechnical Investigations**





#### Reservoir Landslide Risks





#### Stay Informed

#### www.valleywater.org/anderson-dam-project

- Sign up to receive project updates via email.
- View project reports, maps, history and other information.

#### **Tony Mercado**

tmercado@valleywater.org

(408) 630-2342





